

Volume 50 (1) - June 2013





Journal of the Italian Society for Vegetation Science

Phytosociological survey as a baseline for environmental status assessment: the case of hydrophytic vegetation of a deep volcanic lake

M. M. Azzella¹, L. Rosati² & C. Blasi¹

¹ Department of Environmental Biology, La Sapienza University of Rome, P.le A. Moro 5, 00185 Rome, Italy. ² School of Agriculture, Forestry, Food and Environment, University of Basilicata, Via dell'Ateneo Lucano C. da Macchia Romana, 85100 Potenza, Italy.

Abstract

Freshwater ecosystems are strongly endangered throughout Europe as they suffer from ongoing human pressure, pollution and eutrophication. Assessment and monitoring species and habitats is essential to address conservation efforts and evaluate the results of conservation policies. Thus, European Habitats Directive (92/43/EEC) and Water Framework Directive (2000/60/EC) ask for monitoring actions. Nevertheless, knowledge about hydrophytic vegetation of volcanic lakes in Central Italy is still lacking, incomplete or not updated. Herein, we analysed phytosociological data collected in 2010/2012 along six transects performed at Martignano Lake, a small volcanic lake 30 km NW from Rome, where aquatic vegetation was not previously studied. Overall we detected 17 species in 84 relevès: seven species belong to charophytes and ten are vascular plants; species richness for relevès ranges from one to eight; maximum macrophyte growing depth was recorded at 15,3 meters. The presence of eight communities were detected, three belonging to *Charetea fragilis (Charetum asperae, Charetum polyacanthae, Charetum globularis)* and five to *Potametea pectinati (Potametum denso-nodosi, Potamo-Myriophylletum spicati, Potametum pectinati, Ceratophylletum demersi, Najadetum minoris)*. Limological water variables and structural patterns of aquatic vegetation can be considered similar to patterns of other European calcareous deep-water lakes, from the Scandinavian Peninsula to the Balkans. Thus, to assess ecological condition of Martignano Lake, stee Reference Index method developed for German lakes was applied. Results indicated a good status of conservation for Martignano Lake even if, maximum growing depth revealed a negative trend in the last decades. We argue that Reference Index can be a useful method for Central Italy deep volcanic lakes.

Keywords: Characeae, Habitats Directive, macrophytes, Martignano Lake, Water Framework Directive.

Introduction

Aquatic vegetation impacts the geochemical functioning of freshwater ecosystem and is an important driver of freshwater biodiversity (Carpenter & Lodge, 1986; Engelhardt & Ritchie, 2001). However, human pressure, pollution and eutrophication threaten freshwater ecosystems affecting numerous ecosystem services provided by freshwaters (Sala et al., 2000; Dudgeon et al., 2006). The disappearance of macrophytes has a destabilizing effect on the aquatic ecosystem with repercussions on all the components of biota, from diatoms to fish fauna (Sheffer et al., 2001). Thus, they are considered to be of high conservation concern, at European Union level, by Water Framework Directive (2000/60/EC) and many aquatic vegetation types are included in the Habitats Directive (92/43/EC Annex 1; Biondi et al., 2009).

Together, ecosystem characteristics deeply influence aquatic plant growth and distribution (Bornette & Puijalon, 2011; Lacoul & Freedman, 2006). Therefore, macrophytes species and communities could be used as biological indicators of ecological status (see e.g. Lehmann & Lachavanne, 1999; Kolada, 2010). Several studies have shown the influence of water chemical parameters on macrophyte presence and distribution in lakes. Duarte & Kalff (1990) and Vestegaard & Sand-Jensen (2000) have shown that water chemical parameters, principally alkalinity, control the presence of species in the lakes then, ultimately, affecting the floristic difference between lakes. Other characteristics, such as depth, slope or sediment composition affect the distribution of species and community within the lakes.

Thus, the knowledge of the aquatic vegetation is of primary importance both to understand freshwater ecosystems and to implement the awareness of conservation policies, integrated in the framework of European nature management. In Italy, knowledge of aquatic flora and vegetation is scarce especially in the Central and Southern Italian peninsula. In this paper we present a contribution to the knowledge of aquatic vegetation of volcanic lakes in Central Italy, based on recent surveys (2010-2012). The focus is Martignano Lake, where aquatic vegetation was not studied and an environmental status assessment based on this component was not previously performed. Some records of aquatic plant species were only provided in limnological studies regarding zoobenthos (Stella et al., 1972; Mastrantuono, 1995; Mastrantuono & Mancinelli

Corresponding author: Leonardo Rosati. School of Agriculture, Forestry, Food and Environment University of Basilicata, Via dell'Ateneo Lucano 10 - I-85100 Potenza; e-mail: leonardo.rosati@unibas.it 2003, 2005; Mastrantuono *et al.*, 2008) even if, monitoring such habitats is considered extremely urgent for conservation issues and management policies (Azzella *et al.*, 2013a).

In the recent years, following the inputs of Water framework Directive, several methods of evaluating the environmental quality of water bodies were proposed in Europe (see e.g. Melzer, 1999; Pall & Moser, 2009). In particular, in Italy, the Macro-IMMI method, a multimetric index useful in carbonatic lakes of Northern part of Italy, was proposed (Oggioni *et al.*, 2010).

Thus, the aims of this paper are i) to describe the vegetation of Lake Martignano and ii) to assess the quality of the lakes using vegetation as an environmental indicator.

Study Area

Lake Martignano is located 30 km NW from Rome and 2 km East of larger Lake Bracciano (Fig. 1-2) that dominates the Sabatini volcanic complex. Martignano is a small sub circular lake of volcanic origin, without tributaries and emissaries, placed in an area of high nature value lacking in urban settlements. Since 1999, it has been included in the Regional Natural Park of Bracciano-Martignano and considered a "Core Area" for the land ecological network of the Province of Rome (Blasi *et al.*, 2008). Catchment land cover is dominated on gentle slopes by agricultural land (arable land, fruit trees, etc.) and pastures and, on steeper slopes, by oak forests.

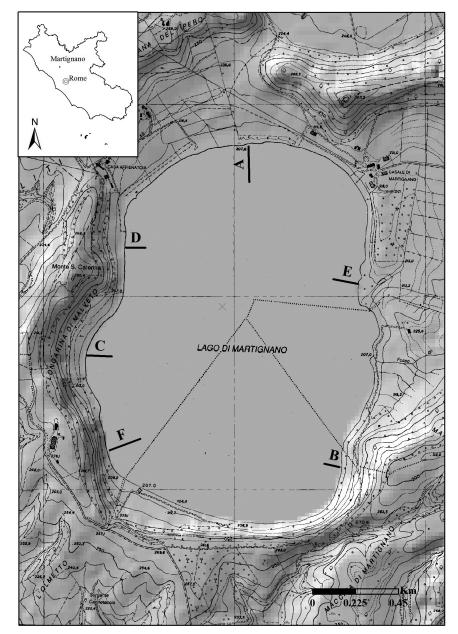


Fig. 1 - Study area and location of surveyed transects. Coordinates of transects starting and ending points are reported in Tab. 1.



Fig. 2 - A historical map (1804) printed in Venice during the Napoleonic age showing the landscape surrounding Martignano lake: the small lake of Stracciacappa was still present, unlike Baccano that was drained. Reproduction courtesy of Marisa De Castro.

Martignano is a caldera resulting from several eruptions during the last hydro-magmatic phase of the Sabatini volcanic complex, dated 80.000-40.000 years BP. The altitude of the lake is 207 m, about 50 m higher than Bracciano; the surface is 2,49 Km² with a drained basin of 6,49 Km². Maximum depth is 54 m (Limno database: Tartari *et al.*, 2004). Instead, recently Puglisi & Scarponi (2011) reported a maximum depth of 62 m and an altitude of 203 m a.s.l. Moreover, they demonstrated huge variations in water levels of the lake during the last 4000 years with a negative trend during the last century. This trend is still occurring, and we observed a water level reduction approximately of 1 m between 2010 and 2012.

The climate shows a typical Mediterranean regime. Annual precipitation amounts to 990 mm; mean annual temperature is 14,5°C. Following the regional phytoclimatic classification (Blasi, 1994) the study area is included in the mesomediterranean subhumid/ humid belt of the transitional mediterranean region, as confirmed in the recent ecological land classification (Blasi & Frondoni, 2011; Capotorti *et al.*, 2012).

Martignano is a dimictic lake and, despite volcanic substrate, has oligo-mesotrophic¹ calcareous water (total phosphorous 11.4 μ g l⁻¹; alkalinity 2.7 meq l⁻¹, pH 7.5). In the past zoological studies nine species of macrophytes were reported (Margaritora *et al.*, 2003) colonizing the substrate down to 20 m of depth.

Data and Methods

To describe qualitative and quantitative features of hydrophytic vegetation, we performed 84 phytosociological releves during the 2010-2012 growing seasons (July) along six transects, perpendicularly placed to the lake shores (Fig. 1). Transects were selected as representative of lake vegetation according to the expert judgment of the authors, using the results of a previous

1: Limnological data refer to mean value evaluate on chemical data on water column, collected in winter (circulation) and summer (stratify water) 2010 and analyzed by IRSA-CNR Brugherio.

survey performed along 18 transects (Azzella *et al.*, 2013b). The number of transects was selected according to Schaumburg (2007). Phytosociological relevès used in this paper are part of a comprehensive database regarding volcanic lakes of the Italian Peninsula (Azzella *et al.*, 2012) and are available into VEGITALY database (Gigante *et al.* 2012; Landucci *et al.* 2012).

We used free diving and batiscope to detect the presence of species and cover at lower depth, underwater remotely operated cameras and a double row rake were used in deep-water. UTM 33 coordinates (datum ED50) of starting and ending points of transects are reported in Table 1. The nomenclature of vascular plants follows Conti et al. (2005); with regard to Characeae we refer to Bazzichelli & Abdelahad (2009). Syntaxonomy at alliance level follows Rivas-Martínez et al. (2002). Habitats are identified according to the Italian interpretation manual of Habitat (Biondi et al., 2009; 2012). Multivariate exploration of datasets were performed in JUICE (Tychy, 2002) using Twinspan modified clustering (Rolececk et al., 2009) and Redundancy analyses (RDA) for ordination. Due to the huge floristic difference between Italian Northern lakes, Macro-IMMI could not be applied to Lake Martignano. On the other hand, our previous sampling has shown the presence of 24 macrophyte species, the dominance of Chara species in the lake and the limnological similarities between Martignano and European calcareous deep-water lakes (Azzella et al., 2013b). In particular, limnological similarities between Martignano Lakes and the "Tkg13" category (Sites of carbonaceous water bodies with a stable stratification and a small catchment area in the North German Lowland) of German lakes (Schaumburg, 2007) allow the use of the Reference Index (RI) to assess trophic condition of Martignano Lake aquatic vegetation. RI was developed to assess water-lake quality evaluating the abundance of sensitive and tolerant species to environmental stressors (Schaumburg et al., 2004; Stelzer et al., 2005). Macrophytes were classified in 3 classes of tolerance: A-species (sensitive) B-species (indifferent) and Cspecies (tolerant). The following formula was used to calculate RI and to determine the ecological status:

$$RI = \frac{\sum_{i=1}^{n_A} Q_{Ai} - \sum_{i=1}^{n_C} Q_{Ci}}{\sum_{i=1}^{n_B} Q_{gi}} \cdot 100$$

- RI = Reference Index
- QA = Quantity of the i-th taxon of species group A
- QC = Quantity of the i-th taxon of species group C
- Qg = Quantity of the i-th taxon of all groups
- A = Total number of taxa in group A
- C = Total number of taxa in group C
- g = Total number of taxa in all groups

Prior to performing any calculations, the nominally scaled values of plant abundance are converted into metric quantities. The Quantity was calculated from the formula: *macrophyte abundance*³ = *Quantity* (Schaumbur *et al.*, 2007). In the original works the authors used the Kohler cover abundance scale (Kohler, 1978) to assess aquatic vegetation. The similarities between Kohler scale and Braun-Blanquet scale allow to find a correspondence between them (Tab. 2) to calculate the quantity.

The calculation of RI takes into account additional types of specific characteristics for each lake type. Only this final value can be used for the total assessment of lakes. We also used the additional characteristics suggested for TKg13-category lakes (Stelzer *et al.*, 2005).

The RI ranges between minus 100 and plus 100. This range was divided into 5 classes that identify the conservation status of the lake, from bad to high status. We applied the RI at three different levels: releve, transect and *syntaxa* level. In particular we calculated a mean RI for each vegetation type and for each transect based on single releves to assess the ecological value of each syntaxon and of each lake sector respectively. Finally, an overall evaluation of ecological status of the lake was performed by means of transects.

Tab. 1 - Starting and ending points coordinates (UTM33 ED50) of the six transect surveyed at Martignano lake.

	ST	ART	END							
TRANSECT	х	У	х	У						
A	278134	4666951	278146	4666805						
В	278616	4665296	278536	4665315						
С	277305	4665894	277421	4665860						
D		4666450								
E	278694	4666250	278613	4666267						
F	277434	4665385	277536	4665422						

Tab. 2 - Conversion table between Kohler scale and Braun-Blanquet scale.

KOHLER	B-B scale	Beschreibung
1	1&+	very rare
2	2	rare
3	3	common
4	4	frequent
5	5	very frequent

Results

We detected overall 17 species in 84 relevès; species richness ranges from one to eight; maximum depth of macrophytic vegetation was recorded at 15,3 meters with a mean of 12,9 m. Following the results of the cluster analysis, five *Chara* vegetation types can be recognized (Figure 3): the three main clusters are each dominated by different stonewort species (*Chara glo*-

bularis, C. polyacantha, C. aspera); on the contrary, clusters in Figure 4 separate communities dominated by vascular plants (e.g. Myriophyllum spicatum, Potamogeton perfoliatus, Ceratophyllum demersum). Species and communities appear to respond mainly to depth and secondarily to slope (Fig. 5), even if other factors such as substratum, wave intensities and human disturbance can influence the communities presence and composition. As a result of multivariate and phytosociological analysis, eight associations, belonging to two classes (Charetea fragilis and Potametea) can be identified in the dataset as in the details described below. Some of the communities of Potametea cannot be properly separated in the divisive cluster analysis because they are rare in Martignano Lake and thus represented in the dataset only by one or few relevès.

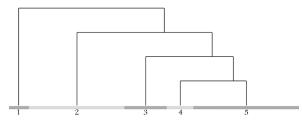


Fig. 3 - Twinspan modified cluster analysys (Rolecek *et al.* 2009) of stoneworts vegetation of Martignano lake. Pseudopsecies cut levels 0, 5, 25%; dissimilarity = total inertia. 1-*Charetum asperae*; 2-*Charetum polyacanthae*; 3-*Charetum globularis* variant with *Ceratophyllum demersum*; 4-*Charetum globularis* var. with *Nitella opaca*; 5-*Charetum globularis*.

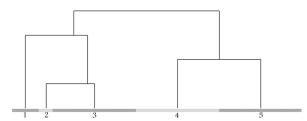


Fig. 4 - Twinspan modified cluster analysys (Rolecek *et al.* 2009) of vascular plant vegetation of Martignano lake. Pseudopsecies cut levels 0, 5, 25%; dissimilarity = total inertia. 1-Potametum nodosi; 2-Potametum pectinati; 3-Najadetum minoris and transition facies; 4-Ceratophylletum demersi; 5-Potamo-Myriophylletum.

Vegetation description

CHARETUM ASPERAE Corillion 1957

Tab. 3, rel. 1-4

Reference Index: 74 (Good status)

Patchy, monospecific, submerged stonewort meadows, lay down at lower depths (0,2-1 m) on sandystony substrata, along wind-exposed shorelines.

Characteristic and dominant species: Chara aspe-

ra. High frequency taxa: *Ceratophyllum demersum*, *Myriophyllum spicatum*, *Potamogeton perfoliatus*.

Contacts are with the communities dominated by vascular plants like Potamogeton perfoliatus and Myriophyllum spicatum. Rarely, Charetum asperae can be detected interspersed with juvenile Phragmites australis rhizomes, on the waterfront of the reed belt. It is completely absent where beaches are intensively used for recreation and tourism.

Chara aspera frequently occurs at lower depths in freshwater lakes where it is generally considered to be threatened by eutrophication (Krause, 1997). It is included in the Great Britain's priority list of species of conservation concern (Bryant & Stewart, 2002).

Charetum asperae is an association of oligo-mesotrophic calcareous still water, on sand or gravel, generally near the shoreline (see e.g. Ellenberg, 1988). In Italy only generic records (alliance level) were reported according to Lisy database (http://www.scienzadellavegetazione.it/sisv/lisy/index.jsp. accessed on 10-01-2013)

CHARETUM POLYACANTHAE Dambska 1966 ex Gabka et Pelechaty 2003

Tab. 3, rel. 5-27

Reference Index: 96 (High status)

Dense, monospecific, submerged stonewort meadows dominated by *Chara polyacantha*; depth ranges from 1 to 10 m. This community constitutes the vegetation belt between 3 to 7 m depth.

Characteristic and dominant species: Chara polyacantha.

Relevè 27 can be considered a transition towards the community characterized by *C. globularis*, founded at higher depths. Relevès 5-8 represent the transition with the contiguous communities of *Potametalia* that belt, quite uniformly, the lake at lower depths.

Communities dominated by *Chara polyacantha* were rarely observed in Europe (e.g. Pelechaty, Pukacz, 2006); in Italy, no presence of *Charetum polyacanthae* was recorded until now; instead, in Bolsena lake, in a similar environment, the presence of *Charetum hispidae* Corillion 1957 was reported by Iberite *et al.* (1995).

CHARETUM GLOBULARIS Zutshi ex Sumberova, Hrivnak, Rydlo & Ot'ahel'ova in Chytry 2011

Tab. 3, rel. 28-60

Reference Index: 4 (Good status)

Submerged, stonewort monophytic or paucispecific communities lay from 6 m down to the maximum depth of surveyed macrophytic vegetation in the lake (15.3 m).

Characteristic and dominant species: Chara globularis.

At higher depths, below 11 m (relevès 54-60), the

community is differentiated by the presence of *Nitella* opaca (*N. opaca* variant - RI: 16); relevè 51 represents uncommon facies with *Chara intermedia*; at lower depths between 7-10 m, relevès 30-38, represent a variant with *Ceratophyllum demersum* (RI: -5); relevès 28-29 can be considered a transition towards *Chare-tum polyacanthae* (RI: 6).

Chara globularis is a widely distributed species with a broad ecological range; in Italy it is the second most

9 - 6 14 - 15 Цщ 9 - 9 ЦC $\frac{39}{10}$ ⊣ ⊲ ∽ − ~ цщ 37 9 ц н $\frac{36}{10}$ Цн 35 9 പമ 8 - 34 ц в × - × цu × - × Цщ $\frac{31}{10}$ ЦΟ _ ∢ ∞ - ∞ 6 - 1 _ ∢ 1 - 28 9 1 10 $\frac{1}{10}$ 10 8 1 25 ЦC 6 1 24 ЦC 1 1 23 цμ 1 22 ЦЧ ц в 7 1 2 Ч 5 1 20 8 1 8 цΩ Charetea fragilis) 6 1 8 ЦШ 5 1 7 цμ 5 1 5 цμ 5 1 5 ЦШ <u>4</u> – 4 Цщ Charetalia hispidae, <u>∞</u> 0 4 ЦC 5 1 2 ⊣ ⊲ цш 5 1 2 цμ 3 10 10 цc 6 - - -(Charion fragilis, ⊣ ⊲ - 1 цm species ци 000 L ЦР v 0 other : units S/L 400 and sμ m N 0 2 nner pectinati 0 10 10 sμ and JZ C 0 2 1 char. species of Potametea Ceratophyllum demersun Potamogeton perfoliatus char. species of associat Potamogeton pectinatus Potamogeton pusillus Subtratum (S=Sand; Phragmites australis Chara polyacanthe Elodea canadensis Chara intermedia Chara globularis number (degrees) Nitella hyalina Myriophyllum Depth (meter) Chara aspera Nitella opaca species L=Loam) Transect Table other s

ab. 3 - Charetea fragilis communities of lake Martignano.

frequently rerecorded *Chara species* after *C. vulgaris* (Bazzichelli & Abdelahad, 2009). It can be found in small ponds or lakes at different depths (0,5-18 m), in meso-eutrophic water, rich in calcium and phosphorus.

A community dominated by *C. globularis* was only recently described validly, as *Charetum globularis*, by Zutshi ex Sumberova, Hrivnak, Rydlo & Ot'ahel'ova (Chytry 2011); in fact, *Charetum fragilis* Fijalkowski 1960 (*C. fragilis* = *C. globularis*) is considered nomen invalidum beacause provisionally described by the Author.

In Italy *Charetum globularis*, sub *Charetum fragilis*, was recorded in some small lakes (Pedrotti, 2004) and ponds (Lastrucci & Becattini, 2008) and recently reported also for lake Trasimeno (Landucci *et al.*, 2011).

POTAMETUM DENSO-NODOSI O. Bolòs 1957 Tab. 4, rel. 1-2

Reference Index: -83 (Bad status)

Some small patches of this community occur near the shore, in places that are not exposed to wind at depth lower than 1,5 m.

Dominant species: *Potamogeton nodosus*. Highly frequent taxa: *Myriophyllum spicatum*.

Potametum denso-nodosi is frequently occurring in meso-eutrophic water bodies, lentic or slowly flowing, at lower depths. It is widely distributed across the Europe and in Italy, coenoses referring to this syntaxon were often indicated as *Potametum nodosi* (Soò 1960) Segal 1964, *Potametum natantis* Soò1927 or *Potametum natantis* Hild 1959 (see e.g. Venanzoni & Gigante 2000). On the other hand, some Authors referred to this community as generic vegetation with *Potamogeton nodosus* (see e.g. Ceschin & Salerno, 2008 and references therein).

POTAMETUM PECTINATI Carstensen ex Hilbig 1971

Tab. 4, rel. 3

RI: -50 (Poor status)

Even if *Potamogeton pectinatus* is not a rare species in Martignano, it is frequently surveyed in several communities of *Potamion*, it rarely forms a specific community where it is the dominant species.

Dominant species: Potamogeton pectinatus.

In Italy, it is a widespread, frequently monospecific association, occurring in eutrophic and hypertrophic waters, with high turbidity and also anoxic conditions, pointing out low water quality. It can be replace by *Potamo perfoliati-Myriophylletum* as a result of increasing eutrophication, as observed at Trasimeno lake (Landucci *et al.*, 2011).

NAJADETUM MINORIS Ubrizsy 1961 Tab. 4, rel. 5-6 Reference Index: -99 (Bad status) Tab. 4 - Potametea pectinati communities of lake Martignano.

Table number Slope (degrees) Depth (meter) Subtratum (S=Sand; L=Loam) Transect	1 0,3 L A	2 40 1 S/L B	,	4 30 0,5 S/L C	5 45 1 S/L B	6 2 2,5 L A	7 5 1 L E	8 15 1 L D	9 2 0,5 L A	10 2 2,5 L B	11 5 1 L A	12 2 2,5 L E	13 5 0,2 S E	14 1 2 L B	15 1 2 L C	16 1 3,3 L A	17 1 7 L D	18 1 4 L D	19 20 3 L D	20 1 5 L D	21 1 6,2 L E	22 5 4 L E	23 1 8,5 L F	24 1 6 L D
Char. species of Potametum denso-nodosi Potamogeton nodosus 5 5																								
Char. species of <i>Potametun</i> Potamogeton pectinatus			5	1			2	2				r	2		2				-					
Char. pecies of <i>Najadetum</i> Najas minor	mino			.	2	5	3	2	2	4		3												
Char. species of <i>Potamo-M</i> Myriophyllum spicatum			r tum s			r	4	3	3	3	2	4	3	3	4	5	2	3	4	3	2	2		
Char. species of <i>Ceratophy</i> Ceratophyllum demersum							r				2	3	2	2	3		2	5	4	5	5	5	4	3
Char. species of <i>Potamion</i> potamogeton perfoliatus Elodea canadensis Potamogeton pusillus Zannichellia palustris				2	r 2 r 2 r 2	r r				3 2 2		4 2	2 2 r	4 3	4 2	3	2	2	2 2	2		2		2
Char. Species of Charetea J Chara polyacantha Chara intermedia Chara globularis Nitellopsis obtusa Chara aspera	fragil	is	r	r r			r r	•			•		r	2		r	- - -					•	r	2

Small patches of this association were surveyed within gaps of *Potamo-Myriophylletum*, at depth between 1 to 2,5 m.

Dominant species: *Najas minor*. Highly frequent taxa: *Elodea canadensis*, *Potamogeton pusillus*.

Najas minor is an annual aquatic plant growing in meso or eutrophic waters, rich in calcium; ecology and morphology of *Najas minor* appears quite similar to that of *N. marina*. However, communities dominated by the former were not frequently recorded in Italy (Landucci *et al.*, 2011). For Volcanic lakes, at Bolsena only *Najadetum majoris* was detected (Iberite *et al.*, 1995).

POTAMO PERFOLIATI-MYRIOPHYLLETUM SPICATI Rivas Goday 1964

Tab. 4, rel. 7-17

RI: -24 (Poor status).

It is the most common *Potamion* community at Martignano Lake, widespread from the shoreline down to 3 m depth, and occasionally higher. It is missing only along the beaches utilized for tourism. Frequently, it is in contact with helophytic belts dominated by *Phragmites australis*, rarely with *Charetum asperae* or *Potametum denso-nodosi*. At higher depths it is substituted by *Charetum polyacanthae*. Dominant species: *Myriophyllum spicatum*, *Potamogeton perfoliatus*. Highly frequent taxa: *Elodea canadensis*, *Ceratophyllum demersum*.

Rel. 7-9 could be considered a variant with *Potamo*geton pusillus and *Najas minor*, frequently founded around 1 m depth. (RI: -49)

The association has a broad ecological range and di-

stribution Italy often recorded in river and lacustrine environment.

CERATOPHYLLETUM DEMERSI HILD 1956 Tab. 4. rel. 18-24

Reference Index: -29 (Poor status)

A community dominated by *C. demersum* was detected at Martignano, only in two transects, at depth ranging from 3 to 6 m and apparently interposed between the vegetation belt of *Potamo-Myriophylletum* and *Charetum polyacanthae*. Rarely, *C. demersum* patches can be found at higher depths (8-9 m), within the stonewort meadow belt. Dominant species: *Ceratophyllum demersum*. Highly frequent taxa: *Potamogeton perfoliatus*, *Myriophyllum spicatum*.

Cerathophyllum demersum displays a broad ecological range, tolerating also anoxic conditions and high water temperatures. *Ceratophyllum demersum* communities were frequently reported in Central Italy (see e.g. references in Landucci *et al.* 2011).

C. demersum can appear both as rooted and as a floating species so the related communities were alternatively classified by different Authors in *Lemnetea* or *Potametea* class. According to Rivas-Martínez (2002) we include this community into a specific alliance, *Ceratophyllion demersi* within *Potametalia* order, as proposed also in Venanzoni & Gigante (2000) and Landucci *et al.* (2011). We highlight the peculiar life form characteristics of ceratophyllids as *C. demersum* that in the beginning grows as a rooted submerged species then, as a consequence of changing environments can become a floating species.

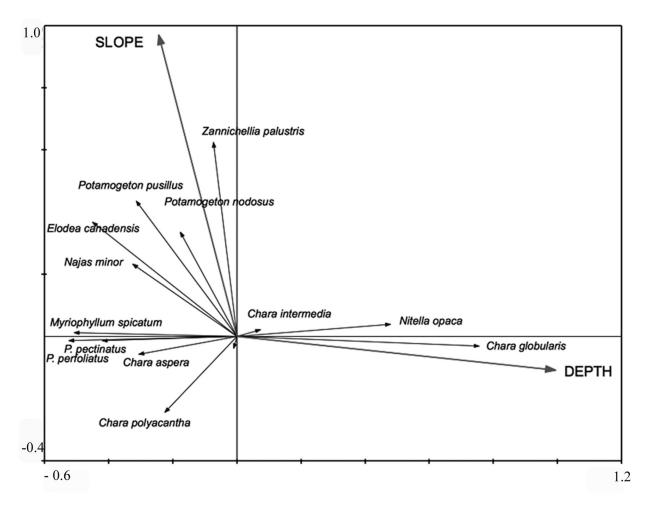


Fig.5 - RDA of hydrophytic vegetation surveyed at Martignano lake (84 releves for 17 species). Data were square root transformed. Percentage of variance explained by axis 1 = 88,4% (p = 0,002).

Vegetation pattern

Two main patterns of hydrophytic plant communities were detected (Fig. 6). The first one (transects C and F) starts with Charetum asperae at lower depths on sandy-stony substratum followed by Potamion communities generally replaced below 4-5 m depth by tall stonewort meadows (Charetum polyacanthae; Charetum globularis). This is the pattern with the higher transect RI, due to the dominance of charophytes from the shore down to the maximum growing depth. The second one is the most frequent and starts with Potamion communities (generally Potamo-Myriophylletum) followed at higher depths by Charetum polyacanthae and Charetum globularis. This pattern is characterized by a lower RI due to the dominance of Potametea community replacing the Charetum asperae. A third pattern type, not shown here, completely misses plant communities at lower depths and corresponds to the beaches used for recreational activities. Herein, aquatic vegetation starts directly with Charetum polyacanthae because vegetation of the first 2 meter depth has been completely depleted.

Reference Index

RI for transects ranges between -13,6 (poor status) to 51.9 (high status) and for syntaxa from -99 (poor status) to 96 (high status). RI values for each transect are showed in Fig. 6. The mean value for the lake calculated by mean transect values is 21,3, corresponding to an overall assessment of "good status" for the lake.

Discussion and Conclusions

During the phytosociological survey we detected the presence of 17 species that represent an amount of regional diversity of volcanic lakes in central Italy that is not negligible. Despite alien species invasion being recognized as a serious threat affecting freshwater ecosystems worldwide, only one exotic species, *Elodea canadensis*, was found in Martignano. *E. canadensis* is naturalized in several Regions of Central and Northern Italy and is considered as invasive in Latium

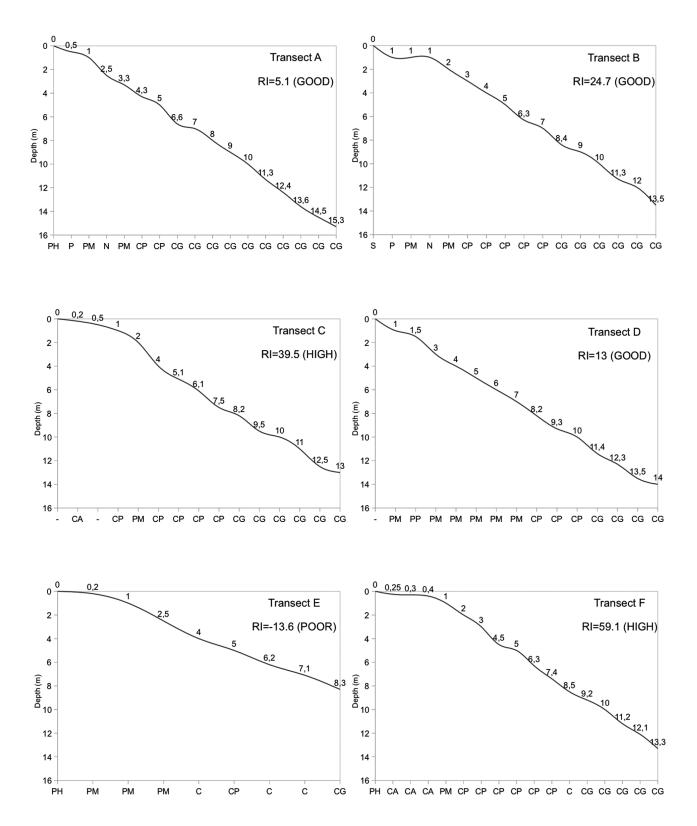


Fig. 6 - Vegetation communities and water depths at Martignano lake along the six transect reported in figure 1. C: *Ceratophylletum demersi*; CA: *Charetum asperae*; CG *Charetum globularis*; CP: *Charetum polyacanthae*; P: *Potametum denso-nodosi*; PH: *Phrag-mitetum*; PM: *Potamo pectinati- Myriophylletum spicati*; PP: *Potametum pectinati*; N: *Najadetum minoris*; S: *Salicetum albae*.

(Celesti-Grapow *et al.* 2010). The species has been present in the lake since 1970 (Stella *et al.*, 1972) and does not apparently show recent variations in presence and abundance, thus can be now considered a stabilized component of *Potamion* communities in the lake. Comparison with previous floristic records (Mastrantuono & Mancinelli, 2003) underlines that no species disappeared during this period. On the contrary, eight species are new records (the major of these are stoneworts), probably as a consequence of a more intensive and accurate survey.

Stoneworts are generally considered as indicators of good status of conservation and the large ones (such as Chara polyacantha) are the first to disappear at the occurrence of pollution (Blindow, 1992; Blindow et al. 2002). As a consequence they are protected, not only in the Habitats Directive, but also in some nations where they are included in special red lists (e.g. Stewart & Church, 1992; Palamar-Mordvintseva & Tsarenko, 2004). The findings of Chara polyacantha and Nitella hyalina can be considered particularly interesting because Chara polyacantha, the dominant species in Martignano Lake, is currently classified as "endangered" in Switzerland and "critical endangered" in Germany, Norway and the Balkans. Nitella hyalina is very rare throughout Europe and considered "critical endangered" in the Balkan countries and Germany (Korsch et al., 2013; Blazencic et al., 2006), "extinct" in Great Britain and Switzerland (Palmer 2008, Joye & Schwarzer, 2012) and "potentially threatened" in Finland (Bjelke, 2010). In addition, considering the recent finding of the rare Lychnotamnus barbatus (Azzella & Abdelahad, 2011), Martignano Lake has to be considered an important conservation site for the Characeae at the national and European level. Then, Martignano is a lake dominated by stonewort meadows and it could be considered a typical Chara-lake (Almquist, 1929). In fact, stoneworts are able to use the dissolved carbonate as a source of CO2 and they are dominant in lakes with high alkalinity and good transparency. Furthermore, they play an important functional role in ecosystems (Kufel & Kufel, 2002; Rodrigo et al., 2007), for example maintaining high transparency of the water (Blidow et al., 2002), counteracting the proliferation of phytoplankton (Mulderij et al., 2003; Berger & Schagerl, 2004) or as a source of food and habitat for many animal species (van den Berg et al., 1997; Noordhuis, 2002). As a matter of fact, Martignano is a host to the most important Netta rufina (Pochard Redcrest) Italian colony, an Anatidae that eats stoneworts and finds herein its ideal wintering habitat.

In Martignano plant communities are arranged mainly along a depth gradient and differences in terms of life-forms and physiognomy reflect different ecological requirements. The hydrophytic vegetation forms a continuous belt in the lake, spanning from few cm depth to 15 m and results absent only at lower depth where the beaches are used for recreational activities. This aquatic vegetation seems to be lesser influenced by water level decrease than riparian and helophytic ones that appear, nowadays, quite fragmented and floristically altered. Probably, the slow decrease of water levels and the high lake depth allow the aquatic communities to shift towards the bottom more efficiently than riparian ones. In fact, coherent with our findings, hydrophytic species are considered more sensitive to water eutrophication and helophytes to water level fluctuation. The vegetation series along the depth gradient (Fig. 6) is quite similar to those reported for Vico Lake (Azzella & Scarfò, 2010), a volcanic lake placed to the north of Sabatini complex.

The identified plant communities can be framed in two habitats of Community interest: *Charetea fragilis* communities belong to habitat 3140 (Hard oligomesotrophic waters with benthic vegetation of *Chara* spp.) and some of *Potametea pectinati* communities (*Potametum denso-nodosi, Potamo-Myriophylletum spicati*) to habitat 3150 (Natural euthrophic lakes with *Magnopotamion* or Hydrocharition-type vegetation). Thus, Martignano should be considered also as a Site of Community Importance.

Currently, to assess ecological status of water bodies many indexes were proposed and the multimetric approach was preferred (Hering et al., 2006). Sampling along transects (Azzella et al., 2013b) allows us to collect data about many ecological metrics, as for example maximum growing depth or characteristic zonation. In our results Chara communities have positive values of Reference Index according to their capability to indicate good status of conservation. Otherwise Potametea communities show the lower values. It's not surprising because "Magno-Potamion" communities are typical of "Natural Eutrophic lakes". Then, in lakes that potentially are characterized by oligotrophyc condition the dominance of Potametea class points out a bad status of conservation and expresses change in the pattern of vegetation mainly due to eutrophication. The assessment of Martignano Lake suggests an increase in eutrophication in the first meters depth, probably as a consequence of intensification in agriculture and recreational use in the catchment. Coherently, the maximum growing depth recorded in this study (15,3 m) was considerably lower than reported in previous studies (20 m in Margaritora et al., 2003) and the lowest RI value and the lower growing depth was recorded in transect "E", the nearest to the catchment main farmland. Despite the negative trend, the quality status of the water body of Martignano can be nowadays considered "good", as pointed out by the mean of RI values for the transects.

We consider that the methodology adopted in this study has considerably increased the knowledge about

vegetation compositions of "Southern Italian" aquatic regions where such features are still incomplete. In fact, despite their conservation value (Rosati *et al.*, 2007), only few Important Plant Areas were based on or included freshwater ecosystems of central Italy volcanic lakes (Blasi *et al.*, 2011), calling for the urgency to improve scientifically based data collection on aquatic plant communities. Indeed, our results will represent a useful baseline for future monitoring actions and to evaluate conservation efforts (Corona *et al.*, 2010).

Finally, we argue that consistent results on environmental quality assessment of deep volcanic lakes can be achieved using the Reference Index methods applied to phytosociological data, in particular if sur-

Syntaxonomical scheme

veyed along transects and joined with other metrics, as the maximum growing depth. This is the first attempt to apply RI to *syntaxa*. To improve the effectiveness of such *syntaxa* as bioindicators a larger number of such observations is desirable. Then, further investigation is necessary to test the RI method on other lakes in the Mediterranean region, in particular to define the reference conditions as requested for a satisfactory application of the European Water Framework Directive.

43

Acknowledgments

Thanks to Marta Leo for revising the english of the manuscript and to Guido Baldi and Emanuela Argenti (Bracciano Regional Park) for their logistic support.

CHARETEA FRAGILIS Fukarek ex Krausch 1964 CHARETALIA HISPIDAE Sauer ex Krausch 1964 Charion fragilis Krausch 1964 Charetum globularis Zutshi ex Sumberova, Hrivnak, Rydlo & Ot'ahel'ova in Chytry 2011 Charetum polyacanthae Dambska 1966 ex Gabka et Pelechaty 2003 Charetum asperae Corillion 1957 POTAMETEA PECTINATI Klika in Klika & v. Novak 1941 POTAMETALIA Koch 1926 Potamion (Koch 1926) Libbert 1931 Potametum denso-nodosi O. Bolòs 1957 Potametum pectinati Carstensen ex Hilbig 1971 Potamo pectinati-Myriophylletum spicati Rivas Goday 1964 Zannichellion pedicellatae Schaminée, Lanjouw & Schipper 1990 ex Pott 1992 Najadetum minoris Ubrizsy 1961 Ceratophyllion demersi Den Hartog & Segal ex Passarge 1996 Ceratophylletum demersi Corillion 1957

References

- Almquist E., 1929. Upplands vegetation och flora. Acta Phytogeographyca Suecica, 1, 1-624.
- Azzella M.M. & Scarfò F., 2010. Atlante della vegetazione ripariale e sommersa della Riserva naturale del lago di Vico. Roma: Edizioni ARP.
- Azzella M.M. & Abdelahad N., 2011. Une station actuelle de Lychnothamnus barbatus (Charophyceae) en Italie Centrale: le Lac de Martignano (Latium). Cryptogamie Algologie, 32(3), 301-307.
- Azzella M.M., Rosati L., Iberite M. & Blasi C., 2012. Macrophytes of Italian Volcanic Lakes Database -EU-IT-007. Biodiversity & Ecology, 4 Vegetation databases for the 21st Century, 401.
- Azzella M.M., Iberite M., Fascetti S. & Rosati L., 2013a. Loss detection of aquatic habitats in Italian volcanic lakes using historical data. Plant Biosystems, DOI:10.1080/11263504.2013.772080.
- Azzella M.M., Ricotta C. & Blasi C., 2013b. Aqua-

tic macrophyte diversity assessment: validation of a new sampling method for circular-shaped lakes. Limnologica-Ecology and Management of Inland Waters. doi:10.1016/j.limno.2013.04.001.

- Bazzichelli G. & Abdelahad N., 2009. Flora analitica delle Caroficee. Roma: Sapienza, Università di Roma.
- Berger J. & Schagerl M., 2004. Allelopathic activity of Characeae. Biologia, Bratislava, 59(1), 9-16.
- Biondi E., Blasi C., Burrascano S., Casavecchia S., Copiz R., Del Vico E., Galdenzi D., Gigante D., Lasen C. & Spampinato G., 2009. Manuale italiano di interpretazione degli habitat della Direttiva 92/43/ CEE. available at http://vnr.unipg.it/habitat/.
- Biondi E., Burrascano S., Casavecchia S., Copiz R., Del Vico E., Galdenzi D., Gigante D., Lasen C., Spampinato G., Venanzoni R., Zivkovic L. & Blasi C. 2012. Diagnosis and syntaxonomic interpretation of Annex I Habitats (Dir. 92/43/EEC) in Italy at the alliance level. Plant Sociology 49 (1): 5-37.

- Bjelke U., 2010. Analys av rödlistade sötvattensarter (No. 6): ArtDatabanken.
- Blasi C., 1994. Fitoclimatologia del Lazio. Fitosociologia, 27, 151-175.
- Blasi C., Zavattero L., Marignani M., Smiraglia D., Copiz R., Rosati L. & Del Vico E., 2008. The concept of land ecological network and its design using a land unit approach. Plant Biosyst 142(3): 540–549.
- Blasi C. & Frondoni R., 2011. Modern perspectives for plant sociology: The case of ecological land classification and the ecoregions of Italy. Plant Biosystems-An International Journal Dealing with all Aspects of Plant Biology, 145(sup1), 30-37.
- Blazencic J., Stevanovic B., Blazencic Z. & Stevanovic V., 2006. Red data list of charophytes in the Balkans. Biodiversity and Conservation, 15(11), 3445-3457.
- Blindow I., 1992. Decline of charophytes during eutrophication: comparison with angiosperms. Freshwater Biology, 28(1), 9-14.
- Blindow I., Hargeby A., & Andersson G., 2002. Seasonal changes of mechanisms maintaining clear water in a shallow lake with abundant Chara vegetation. Aquatic Botany, 72(3), 315-334.
- Bornette G. & Puijalon S., 2011. Response of aquatic plants to abiotic factors: a review. Aquatic Sciences-Research Across Boundaries, 73(1), 1-14.
- Bryant J., Stewart N. & Stace C., 2002. A checklist of Characeae of the British Isles. Watsonia, 24(2), 203-208.
- Capotorti G., Guida D., Siervo V., Smiraglia D. & Blasi C., 2012. Ecological classification of land and conservation of biodiversity at the national level: The case of Italy. Biological Conservation, 147(1), 174–183.
- Carpenter S.R. & Lodge D.M., 1986. Effects of submersed macrophytes on ecosystem processes. Aquatic botany, 26, 341-370.
- Ceschin S. & Salerno G., 2008. La vegetazione del basso corso del Fiume Tevere e dei suoi affluenti (Lazio, Italia). Fitosociologia, 45(1), 39-74.
- Celesti-Grapow L., A Alessandrini, PV Arrigoni, S Assini, E Banfi, E Barni, M Bovio, G Brundu, MR Cagiotti, I Camarda, E Carli, F Conti, E Del Guacchio, G Domina, S Fascetti, G Galasso, L Gubellini, F Lucchese, P Medagli, NG Passalacqua, S Peccenini, L Poldini, F Pretto, F Prosser, M Vidali, L Viegi, MC Villani, T Wilhalm, C Blasi. 2010. Non-native flora of Italy: Species distribution and threats. Plant Biosystems 144 (1):12-28.
- Chytrý M., 2011. Vegetace České republiky 3. Vodní a mokřadní vegetace. Vegetation of the Czech Republic 3. Aquatic and wetland vegetation. Academia, Praha, 827 pp.
- Conti F., Abbate G., Alessandrini A. & Blasi C., 2005. An annotated checklist of the Italian vascular flora.

Roma: Palombi Editori. pp. 420

- Corona P., Blasi C., Chirici G., Facioni L., Fattorini L. & Ferrari B., 2010. Monitoring and assessing oldgrowth forest stands by plot sampling. Plant Biosystems, 144 (1): 171-17.
- Duarte C.M. & Kalff J., 1990. Patterns in the submerged macrophyte biomass of lakes and the importance of the scale of analysis in the interpretation. Canadian Journal of Fisheries and Aquatic Sciences, 47(2), 357-363.
- Dudgeon D., Arthington A.H., Gessner M.O., Kawabata Z.I., Knowler D.J., Leveque C., Naiman R.J., Prieur-Richard A.H., Soto D., Stiassny M.L. J. & Sullivan C. A., 2006. Freshwater biodiversity: importance, threats, status and conservation challenges. Biological Reviews, 81(2), 163-182.
- Ellenberg H.H., 1988. Vegetation ecology of Central Europe. Cambridge University Press. 731 pp.
- Engelhardt K.A.M. & Ritchie M.E., 2001. Effects of macrophyte species richness on wetland ecosystem functioning and services. Nature, 411(6838), 687-689.
- Gigante D., Acosta A.T.R., Agrillo E., Attorre F., Cambria V.E., Casavecchia S., Chiarucci A., Del Vico E., De Sanctis M., Facioni L., Geri F., Guarino R., Landi S., Landucci F., Lucarini D., Panfili E., Pesaresi S., Prisco I., Rosati L., Spada F. & Venanzoni R. (2012). VegItaly: Technical features, crucial issues and some solutions. Plant Sociology, 49(2), 71-79.
- Hering, D., Feld, C. K., Moog, O., & Ofenböck, T. 2006. Cook book for the development of a multimetric index for biological condition of aquatic ecosystems: experiences from the European AQEM and STAR projects and related initiatives. Hydrobiologia, 566, 311-324.
- Iberite M., Palozzi A. & Resini A., 1995. La vegetazione del lago di Bolsena (Viterbo, Italia centrale). Fitosociologia, 29, 151-164.
- Joye A.D. & Schwarzer A., 2012. Lista Rossa Caracee. Specie minacciate in Svizzera, stato 2010: Ufficio federale dell'ambiente, Berna, e Laboratoire d'Ecologie et de Biologie Aquatique dell'Università di Ginevra.
- Kohler, A. 1978. Methoden der Kartierung von Flora und Vegetation von Süßwasserbiotopen.
- Landschaft+ Stadt, 10(2), 73-85.
- Kolada A., 2010. The use of aquatic vegetation in lake assessment: testing the sensitivity of macrophyte metrics to anthropogenic pressures and water quality. Hydrobiologia, 656(1), 133-147.
- Korsch H., Doege A., Rraabe U. & van de Weyer K., 2013. Rote Liste der Armleuchteralgen (Charophyceae) Deutschlands (Vol. 17).
- Krause W., 1997. Charales (Charophyceae). Süsswasserflora von Mitteleuropa, Band 18: Gustav Fischer Verlag.

- Kufel L. & Kufel I., 2002. Chara beds acting as nutrient sinks in shallow lakes - a review. Aquatic Botany, 72(3-4), 249-260.
- Lacoul P. & Freedman B., 2006. Environmental influences on aquatic plants in freshwater ecosystems. Environmental Reviews, 14(2), 89-136.
- Landucci F., Gigante D. & Venanzoni R., 2011. An application of the Cocktail Method for the characterization of the hydrophytic vegetation at Lake Trasimeno (Central Italy). Fitosociologia, 48 (2): 3-22. ISSN: 1125-9078
- Landucci F., Acosta A.T.R., Agrillo E., Attorre F., Biondi E., Cambria V.E., Chiarucci A., Del Vico E., De Sanctis M., Facioni L., Geri F., Gigante D., Guarino R., Landi S., Lucarini D., Panfili E., Pesaresi S., Prisco I., Rosati L., Spada F. & Venanzoni R., 2012. VegItaly: The Italian collaborative project for a national vegetation database. Plant Biosystems, 146(4), 756-763.
- Lastrucci L. & Becattini R., 2008. La vegetazione delle aree umide presso Bosco ai Frati (Firenze, Toscana). Atti Soc. tosc. Sci. nat., Mem.(115), 57-67.
- Lehmann A. & Lachavanne J.B., 1999. Changes in the water quality of Lake Geneva indicated by submerged macrophytes. Freshwater biology, 42(3), 457-466.
- Margaritora F.G., Bazzanti M., Ferrara O., Mastrantuono L., Seminara M. & Vagaggini D., 2003. Classification of the ecological status of volcanic lakes in Central Italy. Journal of Limnology, 62, 49-59.
- Mastrantuono, L. (1995). Composition and structure of the invertebrate fauna in littoral sandy shores of Lake Bracciano (Central Italy) and water quality monitoring. Limnetica, 11, 17-27.
- Mastrantuono L. & Mancinelli T., 2003. Meio-macrobenthic invertebrates associated with submerged vegetation in a Chara-Lake (Lake Martignano, Italy). Atti dell'Associazione Italiana di Oceanologia e Limnologia, 16, 187-201.
- Mastrantuono L. & Mancinelli T., 2005. Littoral invertebrates associated with aquatic plants and bioassessment of ecological status in Lake Bracciano (Central Italy). Journal of Limnology, 64(1), 43.
- Mastrantuono L., Solimini A.G., Noges P. & Bazzanti M., 2008. Plant-associated invertebrates and hydrological balance in the large volcanic Lake Bracciano (Central Italy) during two years with different water levels. Hydrobiologia, 599, 143-152.
- Melzer, A. 1999. Aquatic macrophytes as tools for lake management. Hydrobiologia, 395, 181-190.
- Mulderij G., Van Donk E. & Roelofs J., 2003. Differential sensitivity of green algae to allelopathic substances from Chara. Hydrobiologia, 491(1), 261-271.
- Noordhuis R., van der Molen D.T. & van den Berg M.S., 2002. Response of herbivorous water-birds to

the return of Chara in Lake Veluwemeer, The Netherlands. Aquatic Botany, 72(3), 349-367.

- Oggioni, A., Buzzi, F., & Bolpagni, R. 2010. Indici macrofitici per la valutazione della qualità ecologica dei laghi: MacroIMMI e MTIspecies. In: Indici per la valutazione della qualità ecologica dei laghi. Report CNR-ISE,02-2009.
- Palamar-Mordvintseva G. & Tsarenko P., 2004. Red List of Charales of the Ukraine. International Journal on Algae, 6(4), 305-318.
- Pall, K., & Moser, V. 2009. Austrian Index Macrophytes (AIM-Module 1) for lakes: a Water Framework Directive compliant assessment system for lakes using aquatic macrophytes. Hydrobiologia, 633(1), 83-104.
- Palmer M., 2008. Plants of British standing waters: A conservation fact file: Joint nature conservation committee.
- Pedrotti F., 2004. Ricerche geobotaniche al Laghestel di Piné (1967-2001). Braun-Blanquetia 35: 1-55.
- Pelechaty M. & Pukacz A., 2006. Charophyte species and communities of different types of water ecosystems of the Ziemia Lubuska region (Western Poland). Biodiv Res Conserv, 1-2, 138-142.
- Puglisi C. & Savi Scarponi A., 2011. Le variazioni di livello del lago di Martignano (Roma) nella cronologia olocenica. Retrieved 10-02, 2013, from www. fastionline.org/docs/FOLDER-it-2011-233.pdf
- Rivas-Martínez S., Díaz T.E., Fernández-González F., Izco J., Loidi Arregui J., Fernandes Lousa M. & Penas Merino A.,2002. Vascular plant communities of Spain and Portugal: Addenda to the syntaxonomical checklist of 2001. Itinera Geobot 15 (2): 433-922.
- Rodrigo M.A., Rojo C., Alvarez-Cobelas M. & Cirujano S., 2007. Chara hispida beds as a sink of nitrogen: Evidence from growth, nitrogen uptake and decomposition. Aquatic botany, 87(1), 7-14.
- Rolecek J., Tichý L., Zelený D. & Chytrý M., 2009. Modified TWINSPAN classification in which the hierarchy respects cluster heterogeneity. Journal of Vegetation Science, 20, 596-602.
- Rosati L, Marignani M. & Blasi C. 2008. A gap analysis comparing Natura 2000 vs National protected Area network with potential natural vegetation. Community ecology 9:147-154.
- Sala O.E., Chapin F.S., Armesto J.J., Berlow E., Bloomfield J., Dirzo R., Huber-Sanwald E., Huenneke L.F., Jackson R.B. & Kinzig A., 2000. Global biodiversity scenarios for the year 2100. Science, 287(5459), 1770-1774.
- Schaumburg, J., Schranz, C., Hofmann, G., Stelzer, D., Schneider, S., & Schmedtje, U. 2004. Macrophytes and phytobenthos as indicators of ecological status in German lakes-a contribution to the implementation of the water framework directive. Limnologica-Ecology and Management of Inland Waters, 34(4),

302-314.

- Schaumburg, J., Schranz, C., Stelzer, D., & Hofmann, G. 2007. Action Instructions for the ecological Evaluation of Lakes for Implementation of the EU Water Framework Directive: Makrophytes and Phytobenthos. Bavarian Environment Agency.
- Scheffer M., Carpenter S., Foley J.A., Folke C., & Walker B., 2001. Catastrophic shifts in ecosystems. Nature, 413(6856), 591-596.
- Stella E., Margaritora F., Palmegiano G. & Bazzanti M., 1972. Il Lago di Martignano: prime osservazioni sulla struttura e distribuzione delle biocenosi. Rend. Acc. Naz. Lincei, 22, 3-17.
- Stelzer, D., Schneider, S., & Melzer, A. 2005. Macrophyte based assessment of lakes–a contribution to the implementation of the European Water Framework Directive in Germany. International review of hydrobiology, 90(2), 223-237.

Stewart N. & Church, J., 1992. Red Data Books of Bri-

tain and Ireland Stoneworts.

- Tartari G., Buraschi E., Monguzzi C., Marchetto A., Copetti D., Salerno F., Previtali L., Tatti S., Barbiero G. & Pagnotta R., 2004. Progetto LIMNO: qualità delle acque lacustri italiane. Vol. 1: sintesi dei risultati. Quaderni Istituto Ricerca sulle Acque, 120, 334.
- Tichý L., 2002. JUICE, software for vegetation classification. Journal of Vegetation Science, 13, 451-453.
- Van den Berg M.S., Coops H., Noordhuis R., van Schie J. & Simons J., 1997. Macroinvertebrate communities in relation to submerged vegetation in two Chara-dominated lakes. Hydrobiologia, 342, 143-150.
- Venanzoni R. & Gigante D., 2000 Contributo alla conoscenza della vegetazione degli ambienti umidi dell'Umbria (Italia). Fitosociologia 37(2): 13-63.
- Vestergaard O. & Sand-Jensen K., 2000. Alkalinity and trophic state regulate aquatic plant distribution in Danish lakes. Aquatic Botany, 67(2), 85-107.